# BALMORAL PLACE

### NEW MASTER PLANNED COMMUNITY DEVELOPMENT OPPORTUNITY





### **BALMORAL PLACE** 201-288 BALMORAL PLACE, PORT MOODY

SITE AREA	4.88 ACRES
CURRENT ZONING	RM1
OCP DESIGNATION	MULTI-FAMILY RESIDENTIA
PROJECTED FSR	3.40 BLENDED (CONCEPTU)
LIST PRICE	BID PROCESS

#### **THE OFFERING**

The Vendor has adopted an unpriced, modified bid process. On behalf of the owners of the Strata Corporation NWS1808 (collectively the "Vendor"), CBRE Limited (CBRE) (the Interested parties are invited to submit an offer in the form "Agent") is pleased to offer for sale 201-288 Balmoral Place, of a Letter of Intent (the form of which will be provided upon Port Moody, BC (the "Property"). request) that addresses the requirements below:

Covering an expansive 4.88 acre site, existing improvements include 88 stratified townhouse units. The site is exceptionally located, across from Eagle Ridge Hospital and minutes from the bustling Suter Brook and Newport Villages in Port Moody. The Property is considered to be a trophy redevelopment opportunity for a Purchaser to construct a high-end, multiphase, master planned community comprised of multiple building forms.

#### **THE OFFERING PROCESS**

The Vendor is a strata corporation. Any offer to purchase all 88 strata lots and common property comprising Strata Plan NWS1808 is subject to the provisions of the Strata Property Act. All prospective purchasers will be advised of an offer submission date after an initial marketing period.





#### **SUBMISSION GUIDELINES**

- Purchase Price and confirmation of the deposits payable for the Property;
- 2. Name of the prospective Purchaser(s) and contact information:
- 3. Terms and conditions of closing;
  - 4. Schedule of timing and events to complete Closing and:
  - 5. Confirmation that the Property is being purchased on an "as-is" basis

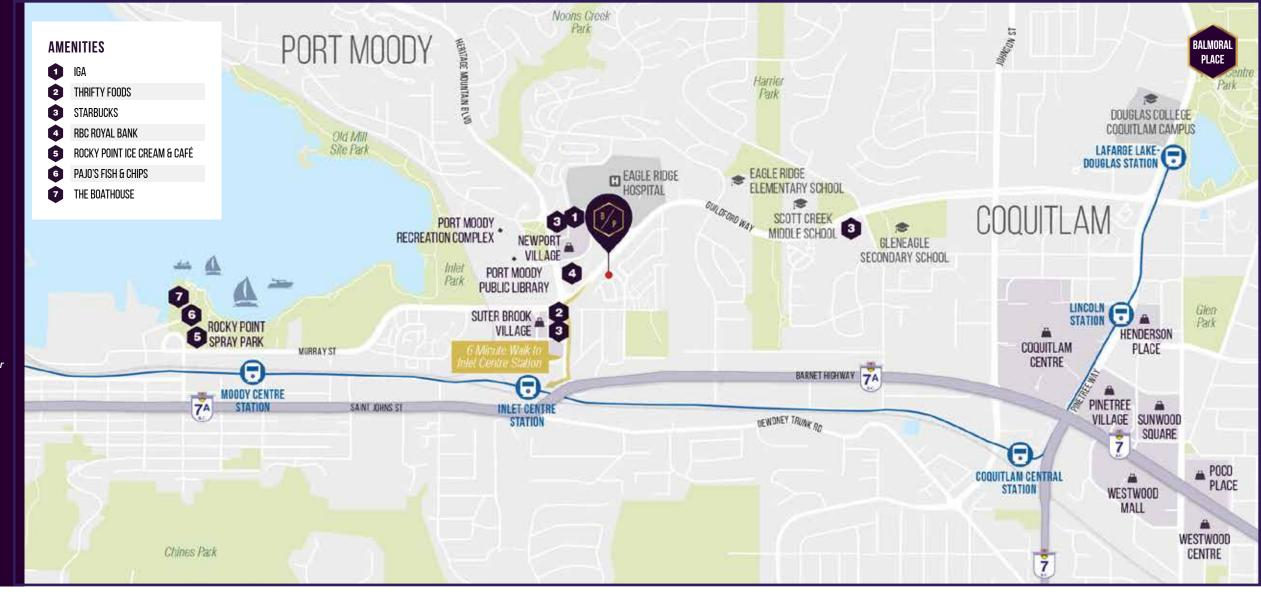
#### **BID SUBMISSIONS DATE**

To be announced following the full marketing process.



### **PROPERTY SUMMARY**

ADDRESS	201-288 Balmoral Place, Port Moody, BC
YEAR BUILT	1981
CURRENT IMPROVEMENTS	88 Stratified Units
SITE SIZE & DIMENSIONS	4.88 Acres (Approx)* 212,573 SF (Approx)*
EXISTING BUILDING AREA	112,703 SF (Approx)*
*All measurements are approx. & Subject to verification by the Purchas	
CURRENT ZONING	RM1
OCP LAND USE DESIGNATION	Multi-Family Residential & High-Rise Residential
PROJECTED FSR	3.40 Blended (conceptual)
LIST PRICE	BID PROCESS



#### **PROPERTY PROFILE**

The offering provides an exceptional opportunity to acquire a large scale trophy redevelopment site, currently improved with a townhouse complex comprising 88 townhouse units.

The property sits on an expansive 4.88 acre (212,573 SF) irregular shaped site located on the corner of Guildford Way and Balmoral Place in the City of Port Moody. The property features lush, green-space on a northwest sloping lot providing privacy from the busy Guildford Way. Balmoral Place benefits from unparalleled exposure to both vehicle and pedestrian traffic, with approximately 655 feet of frontage along Balmoral Place to the East and approximately 565 feet of frontage along Guildford Drive to the North.

The redevelopment of the Subject Property into a multi-phase, master planned community would enhance and significantly contribute to the current limited housing options in Metro Vancouver.

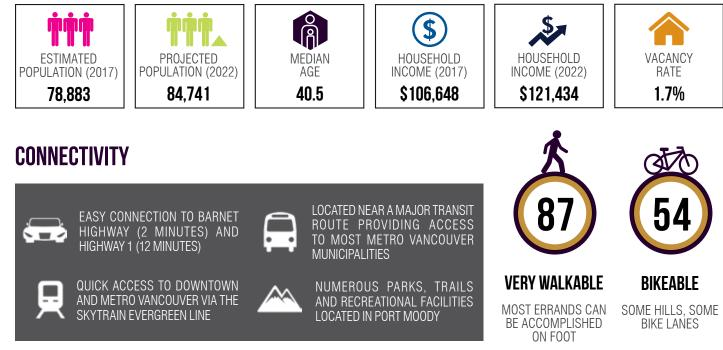
#### LOCATION OVERVIEW

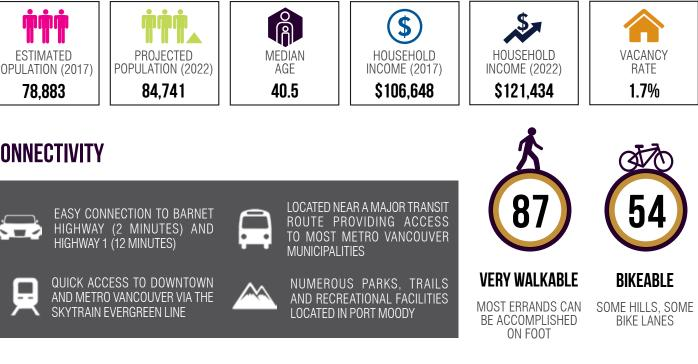
Balmoral Place is located on the Southeast corner of Guildford Way and Balmoral Place, just minutes from Newport Village, Suter Brook Village and Eagle Ridge Hospital. Both Newport and Suter Brook Villages are examples of recently completed Master Planned, mixed-use development communities.

Suter Brook and Newport Villages feature numerous amenities including: Thrifty Foods, IGA, Kin's Market, Pharmasave, BC Liquor Store, Vancity, TD, RBC, Starbucks, JJ Bean, Cobs Bread, Browns Social House and the nearby Port Moody Rec Centre Complex and Public Library.

The City of Port Moody has become a thriving, rapidly growing community nestled between Burnaby and Coquitlam with a multitude of convenient transit options servicing most areas throughout the Tri-Cities and Metro Vancouver via the new Skytrain Evergreen Line and the West Coast Express.

#### **NEIGHBORHOOD DEMOGRAPHICS** (Within 3 KM of the Subject Property)







#### **OFFICIAL COMMUNITY PLAN**

The Coronation Park Neighborhood Plan Area, as part of the Port Moody Official Community Plan designates the land use for Balmoral Place site as Multi-Family Residential & High-Rise Residential. While the permitted density for those designations are not specifically stated in the plan, the following excerpt from Section 15.3.1 of the Port Moody OCP provides further details on each of the land uses:

- + Hi-Rise Residential: Slender towers on 3-storey podium, with ground-oriented housing (maximum 26 storeys)
- + Low-Rise Residential: Mix of townhomes and apartments (maximum 4 storeys)

\*Prospective Purchasers should consult with the planning department to discuss their individual development concepts



#### LEGEND

MULTI-FAMILY RESIDENTIAL HIGH-RISE RESIDENTIAL MIXED USE - INLET CENTRE MIXED USE - MOODY CENTRE MIXED EMPLOYMENT

#### **DEVELOPMENT POTENTIAL AND VISION**

Balmoral Place is located within the Coronation Park Neighborhood Plan Area which is envisioned as a transit-oriented and pedestrian/biker friendly community. This area will be made up of a combination of residential and mixed-use buildings. comprising of housing forms that range from stacked townhomes and low-rise apartments to high-rise residential towers. The City's vision is to have ground-oriented amenities/shops and rapid-transit to be servicing the increased amount of residents to create a vibrant community in Port Moody.

Compared to the rest of the Coronation Park Area, the Subject Property is one of the more "development ready" sites due to the various roadways providing access to the Property. Currently, the City of Port Moody in conjunction with the City of Coquitlam are in the planning stages of adding a connection into Coronation Park off Barnet Highway, which will provide an additional access point for residents within Coronation Park. Further, the City of Port Moody also plans to add a pedestrian overpass connecting Coronation Park with the Inlet Center SkyTrain station, which will enhance pedestrian access to public transit.

A developer will have the opportunity to develop high-density developments along Guildford Way with a mix of lower density developments in the form of townhomes and apartments in the interior portions of the site. The redevelopment of Balmoral Place is an exciting and extremely rare opportunity for a developer to acquire and develop a strategic site with a stand-alone master planned community in the heart of one of the more sought after markets in Metro Vancouver.

## CONTACT

LANCE COULSON PERSONAL REAL ESTATE CORPORATION EXECUTIVE VICE PRESIDENT STRATA WIND-UP & PROPERTY SALES 604 662 5141 | LANCE.COULSON@CBRE.COM

#### **MITCH CRAMP**

VICE PRESIDENT STRATA WIND-UP & PROPERTY SALES 778 372 1943 | MITCHELL.CRAMP@CBRE.COM

#### JIM SZABO

PERSONAL REAL ESTATE CORPORATION Vice Chairman National Investment Team 604 662 5125 | JIM.SZABO@CBRE.COM



STRATA WIND-UP & PROPERTY SALES

#### CBRE LIMITED | 1021 WEST HASTINGS STREET | SUITE 2500 | VANCOUVER, BC | V6E 0C3

This disclaimer shall apply to CBRE Limited, Real Estate Brokerage, and to all other divisions of the Corporation; to include all employees and independent contractors ("CBRE"). The information set out herein, including, without limitation, any projections, images, opinions, assumptions and estimates obtained from third parties (the "Information") has not been verified by CBRE, and CBRE does not represent, warrant or guarantee the accuracy, correctness and completeness of the Information. CBRE does not accept or assume any responsibility or liability, direct or consequential, for the Information or the recipient 's reliance upon the Information. The recipient or the Information may deem necessary to verify the Information price to placing any reliance upon the Information may change and any property described in the Information may be withdrawn from the market diat any time without notice or obligation to the recipient from CBRE. CBRE and the CBRE logo are the service marks of CBRE Limited and/or its atfliated or related companies in other countries. All other marks displayed on this document are the property of their respective owners. All Rights Reserved. Mapping Sources: Canadian Mapping Services canadamapping@cbre.com; DMTI Spatial, Environics Analytics, Microsoft Bing, Google Earth.

